
## Three Cities with Emerging Open Space Systems


An analogous urban floodway is transformed into the next urban neighborhood in Denver...



## Denver's South Platte River Park

The South Platte River flows for more than ten miles through the City and County of Denver. A recreational greenway since the mid-1970s when flood events brought it to the region's attention, this urban watershed was the subject of a long-range planning effort in the late 1990s.

Recreational uses within the greenway include a constructed whitewater boating course, jogging and cycling paths. New residential uses are planned to line the River Park and will become a premier residential address in the downtown area.






## A long lost treasure is reinvigorated....

## Houston's Buffalo Bayou

Over the next 20 years, Houston's Buffalo Bayou will be transformed from a sewer and floodway to a 10-mile stretch of urban waterfront. City and county agencies, private landowners and citizens joined to form this vision for a new public recreational resource, and to begin the major infrastructure improvements that will enable the vision to be achieved.



(Images: Thompson Design Group, Inc./EcoPLAN and Buffalo Bayou Partnership)